

Can't find a pulse? Celtic bean (*Vicia faba* L.) in British prehistory

Edward R. Treasure & Mike J. Church

To cite this article: Edward R. Treasure & Mike J. Church (2016): Can't find a pulse? Celtic bean (*Vicia faba* L.) in British prehistory, *Environmental Archaeology*, DOI: [10.1080/14614103.2016.1153769](https://doi.org/10.1080/14614103.2016.1153769)

To link to this article: <http://dx.doi.org/10.1080/14614103.2016.1153769>



© 2016 The Author(s). Published by Taylor & Francis.



Published online: 31 Mar 2016.



Submit your article to this journal [↗](#)



Article views: 14



View related articles [↗](#)



View Crossmark data [↗](#)

Can't find a pulse? Celtic bean (*Vicia faba* L.) in British prehistory

Edward R. Treasure, Mike J. Church

Department of Archaeology, Durham University, UK

Archaeobotanical research on prehistoric crops in Britain has primarily focussed on cereals and the potential importance of alternative crops, such as pulses, has often been overlooked. This paper reviews evidence for Celtic bean (*Vicia faba* L.) in British prehistory, using a database of archaeobotanical assemblages from 75 sites. Celtic bean is rare in the Neolithic – Early Bronze Age and it only becomes frequent from the Middle Bronze Age (ca. 1500 cal BC) onwards, particularly in southern England. Though there is a paucity of evidence at many sites, it is suggested that this reflects a preservation bias and in some areas at least, Celtic bean formed an important element of past agricultural systems.

Keywords: Pulse, Celtic bean, Prehistoric Britain, Archaeobotany

Introduction

Within the last few decades, knowledge of crops in prehistoric Britain has significantly expanded and benefited from extensive sampling programmes to recover plant remains. In particular, the expansion of developer-funded archaeology has resulted in the creation of large archaeobotanical datasets (Hall and Kenward 2006). Despite this, archaeobotanical research on prehistoric crops in Britain has primarily focussed on cereals and the potential role of alternative crops has received comparatively little study. There is considerable evidence to indicate that a wide range of crops were cultivated in prehistoric Britain, including oil crops, such as flax, opium poppy and brassicas, and also pulses, such as pea and Celtic bean (Pelling and Campbell 2013, 58). This paper draws upon a large and predominantly untapped archaeobotanical dataset for prehistoric Britain, focussing on evidence for an understudied crop, Celtic bean (*Vicia faba* L.).

Celtic bean (*Vicia faba* L.) (Figs. 1 and 2), also referred to as Horse bean, is a member of the Fabaceae family. Celtic bean seeds are small, sub-oval and rounded in shape, although significant morphological variability exists between seeds and it is possible that sub-varieties were present across prehistoric Europe (Renfrew 1973, 108; Zohary *et al.* 2012, 89–92).

Written sources indicate that beans were an important component of Medieval diets in Europe, being particularly valued as a protein-rich food, often amongst poorer populations where it served as a substitute for meat (Hanawalt 1986; Dyer 1989; Pounds 1994; Rippon 2001; Moffett 2006). This is clearly reflected in an extract from a late-fourteenth century

document which stated that ‘labourers of old were not wont to eat of wheaten bread; their meat was of beans ...’ (Hanawalt 1986, 55). In addition to human consumption, beans also provided a high quality animal fodder alongside other pulse crops, such as peas (Hamilton and Thomas 2012, 52; Moffett 2006, 53; Rippon 2004). In crop husbandry regimes, beans were cultivated as both a garden and field crop and the benefits of cultivating beans to improve soil fertility was well-established and clearly recognised by the Medieval period (Gross and Butcher 1995, 109; Pounds 1994, 200; Rippon 2001; Tusser 1580). Moreover, beans were extensively cultivated across north-west Europe in areas of reclaimed marshland owing to their tolerance of brackish soils (Behre 2004; Hanawalt 1986; Rippon 2001; Rippon *et al.* 2014). Despite the importance of this crop in Medieval Europe, the potential role of Celtic bean in prehistoric Britain has not been studied in detail.

Therefore, the aim of this paper is to review evidence for Celtic bean (*Vicia faba* L.) in prehistoric Britain using evidence from 75 sites. The primary research questions are:

- (i) What is the nature of the evidence for Celtic bean in British prehistory?
- (ii) What was the nature of crop husbandry practices and cultivation conditions?
- (iii) What is the significance of Celtic bean for agriculture in British prehistory?

Review methodology

Evidence for Celtic bean in prehistoric Britain was collated from published and un-published sources. This review includes 73 records of charred plant remains

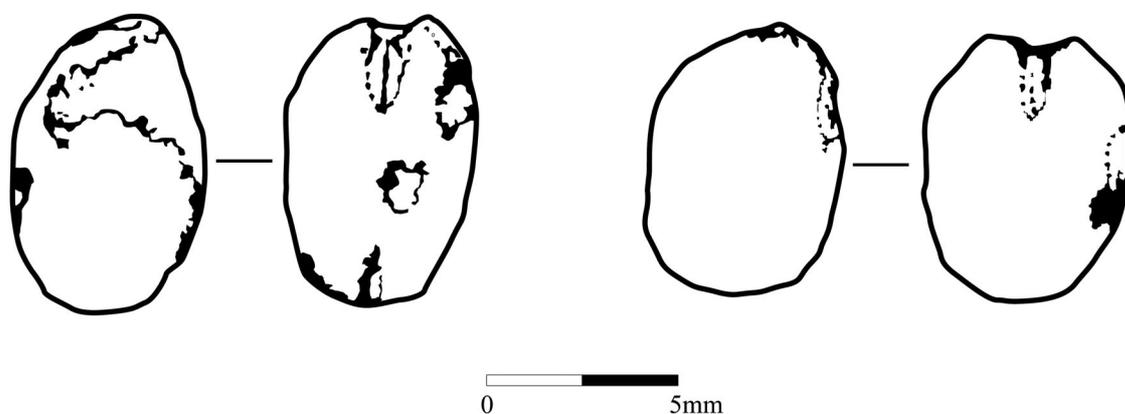


Figure 1 Celtic bean (*Vicia faba* L.) from a Middle Bronze Age site, Le Pinnacle, Jersey (Carruthers 2001). Reproduced with permission of the Royal Archaeological Institute.

and two records of pottery impressions. Charred remains identified as ‘cf.’ (probable/possible) and 4 records of Celtic bean/Pea (*Vicia faba/Pisum sativum*) are included.

Sites were classified into generic chronological periods (Table 1) and the location of each site plotted in Fig. 3. The quantity of charred beans were recorded numerically where possible or on a scale of abundance. Two bean halves were recorded as one bean, and three bean fragments were recorded as one bean. To provide a comparison, the quantity of cereal grains was also recorded for each site. The summary dataset is presented in Appendix 1. Evidence for other crops (pea, wheat, barley and

flax) was recorded on a presence/absence basis to assess if there was a relationship between the cultivation of Celtic bean and other crops (Supplementary Data 1). Where possible, Celtic bean dimensions and evidence for weed seeds associated with concentrations of beans were noted to provide a broad indication of crop husbandry practices. Although this review is comprehensive, it is inevitable that a small number of sites have been overlooked, especially unpublished assemblages in grey literature.

Results

In total, 75 records of Celtic bean were identified through the literature review, including six Neolithic – Earlier Bronze Age sites, 34 Later Bronze Age sites and 35 Iron Age sites. The primary results are summarised below and in Fig. 4:

- (i) Small assemblages of Celtic bean, typically fewer than 25 beans, or even smaller quantities, are present at most sites.
- (ii) Large caches of Celtic bean, consisting of hundreds or thousands of beans, are rare and have only been identified at a small number of sites.

Neolithic and Early Bronze Age (ca. 4000–1500 cal BC)

Evidence for Celtic bean in the Neolithic and Earlier Bronze Age is rare, with only five records dating to this period. Two of the earliest dated records are a



Figure 2 Modern Celtic black broad bean (*Vicia faba* L.), which produces seeds that are morphologically similar to prehistoric finds of Celtic bean.

Table 1 Chronological periods used in this study based on Roberts *et al* (2013) and Cunliffe (2005)

Period	Date range	
Mid Neolithic	3500–3000	cal BC
Late Neolithic	3000–2200	cal BC
Early Bronze Age	2200–1500	cal BC
Middle Bronze Age	1500–1100	cal BC
Late Bronze Age	1100–800	cal BC
Early Iron Age	800–400/300	cal BC
Middle Iron Age	400/300–100	cal BC
Late Iron Age	100 cal BC–100	cal AD

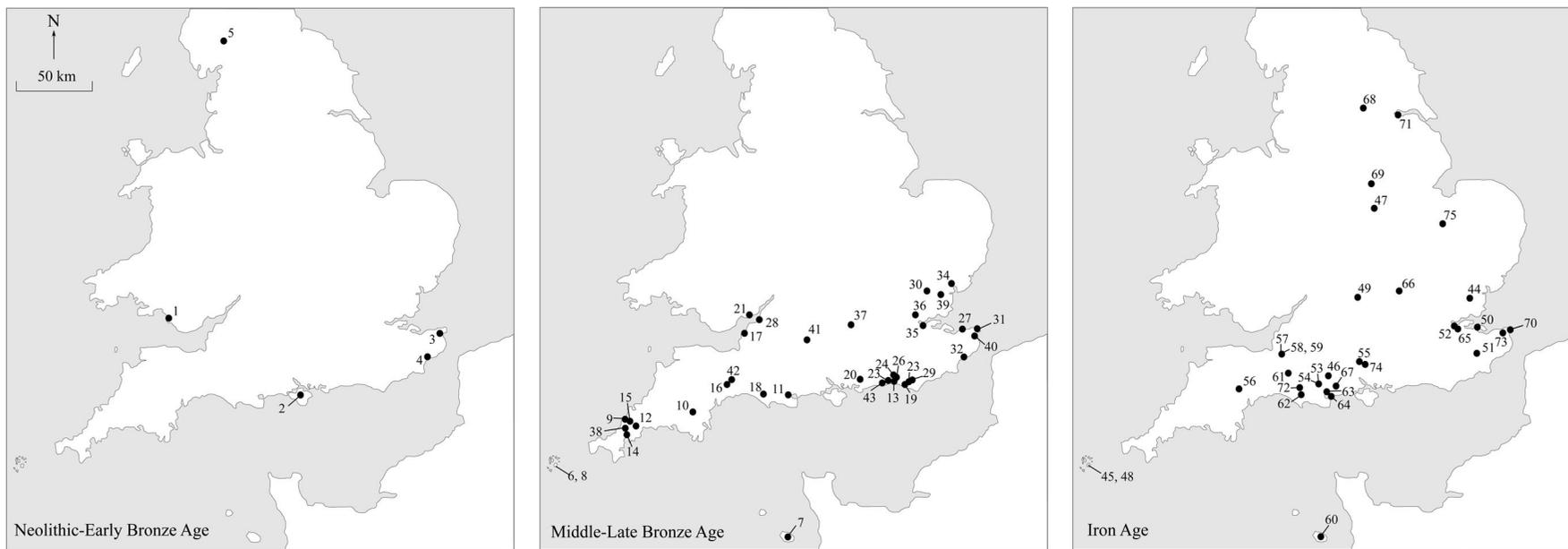


Figure 3 Sites with evidence for Celtic bean in Britain from the Neolithic to the Iron Age. The site numbers correspond to Appendix 1.

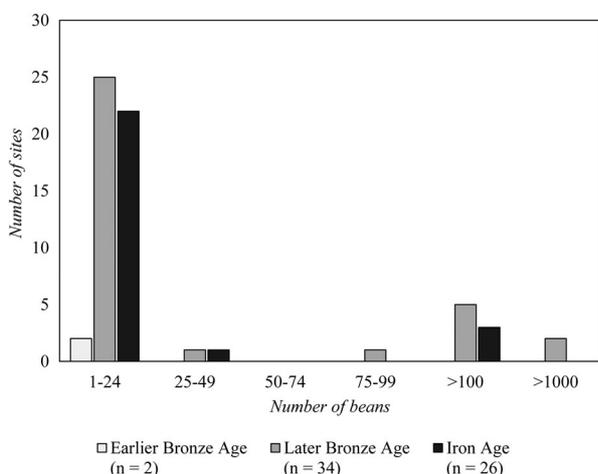


Figure 4 Number of sites in the Earlier Bronze Age, Later Bronze Age and Iron Age with the number of beans present in each assemblage (1–24, 25–49, 75–99, >100 and >1000). The number of sites in each grouping is indicated in parentheses.

Middle Neolithic pottery impression at Ogmone, Galmorgan (Site 1: Hillman 1981a; Gibson 1998) and an Early Bronze Age pottery impression from Newbarn Down, Isle of Wight (Site 2: Scaife 1982). At Monckton Road, Kent, charred Celtic bean fragments and spelt wheat (directly dated to the EBA) have been recovered from Early Bronze Age features (Site 3: Martin *et al.* 2012). Possible evidence for Celtic bean has also been recovered from an Early Bronze Age barrow ditch at Saltwood Tunnel, Kent (Site 4: Stevens 2006a). All of these sites are situated in close proximity to the coast across southern Britain.

Celtic bean was recovered from a feature associated with an Early Bronze Age cairn at Hardendale Nab, Cumbria (Site 5: Huntley 1988; Williams and Howard-Davis 2005), although later Roman/Medieval disturbance could indicate that the remains

Table 2 Weed seed data from pit W207 at Saltwood Tunnel, Kent (Site 32: Stevens 2006a)

Common name	Quantity	%
Bracken	1	0.5
Scarlet Pimpernel	1	0.5
Curled Dock	1	0.5
Dock	2	0.9
Black-bindweed	2	0.9
Pale Persicaria/Redshank	2	0.9
Grasses	2	0.9
Wall/Thyme-leaved Speedwell	2	0.9
Oat/Brome	4	1.8
Goosefoot	7	3.2
Brome	9	4.1
Oat	13	5.9
Fat-hen	41	18.6
Tare/Pea	41	18.6
Henbane	44	19.9
Cleavers	49	22.2
Total number of weed seeds	221	n.a.
Cereal grains/chaff	109	n.a.
Celtic bean	6801	n.a.

are intrusive. Celtic bean recovered from Neolithic features at Capel Eithin, Anglesey (Williams 1999) and Whitehorse Stone, Kent (Giorgi 2006a) are probably intrusive and therefore excluded from this review. At Whitehorse Stone, Kent, a possible Celtic bean was recovered from the post-hole of an Early Neolithic structure, however the sample also contained an iron nail and modern glass (Giorgi 2006a). At Capel Eithin, Anglesey, a single Celtic bean was recovered from a Late Neolithic context, however, the author notes that there is strong evidence for intrusive plant remains at the site (Williams 1999). Celtic bean was possibly recovered from a Chalcolithic/Late Neolithic context at Le Pinnacle, Jersey, although the precise context of these finds are uncertain (Site 7: Carruthers 2001).

Middle–Late Bronze Age (1500–800 cal BC)

Evidence for Celtic bean significantly increases from the Middle Bronze Age onwards, with sites distributed across southern England and often in close proximity to the coast. All of the evidence has been recovered from contexts associated with settlement activity. Though evidence for Celtic bean is extremely sparse at most sites, large caches have been recovered from eight sites. The evidence from two late Bronze Age sites, Foster’s Field, Dorset (Site 33: Jones 2009, 2012) and Saltwood Tunnel, Kent (Site 32: Stevens 2006a), stand out in particular due to the recovery of near-pure caches consisting of thousands of charred beans. A near-pure assemblage of Celtic bean was recovered from Mackie Avenue, West Sussex (Site 24: Smith 2010), whilst large caches of Celtic bean, consisting of hundreds of charred beans, have been recovered from Le Pinnacle, Jersey (Site 7: Carruthers 2001), Frog Hall Farm, Essex (Site 34: Murphy 2001), Lower Hoddern Farm, Kent (Site 19: Allot 2010) and Trevilson, Cornwall (Site 15: Jones 2004).

Evidence for weed seeds associated with concentrations of Celtic bean was either absent or extremely sparse at Mackie Avenue (Site 24: Smith 2010), Frog Hall Farm (Site 34: Murphy 2001), Trevilson (Site 15: Jones 2004) and Foster’s Field (Site 33: Jones 2009, 2012). However, at Saltwood Tunnel (Site 32: Stevens 2006a) a substantial quantity of weed seeds (>200) were associated with a deposit of more than 6000 beans and predominantly comprised of fat-hen (*Chenopodium album* L.), tare/pea (*Vicia* L./*Lathyrus* sp. L.), henbane (*Hyoscyamus niger* L.) and cleavers (*Galium aparine* L.) (Table 2).

Iron Age (800 cal BC–43 cal AD)

Evidence for Celtic bean during the Iron Age is present at 35 sites and there is a similar geographical trend to the Later Bronze Age with most sites located across southern England. In central and northern England,

evidence for Celtic bean is rare and should be treated with caution as only possible records of Celtic bean were identified at Gamston, Nottinghamshire (Site 69: Moffett 1991), Wanlip, Leicestershire (Site 47: Monckton 1998) and Dragonby, Lincolnshire (Site 71: van der Veen 1996a). Equally, the evidence from Ferrybridge, West Yorkshire (Site 68: Alldritt 2005) is uncertain and may be intrusive as charred grape seeds (*Vitis* sp.) were also present, a plant which is common in the Roman/Medieval period (Pelling *et al.* 2015). Evidence for Celtic bean has only been recovered from contexts associated with settlement activity.

As with the preceding Later Bronze Age, evidence for Celtic bean is extremely sparse at many sites, and only four sites have produced large quantities of Celtic bean. In particular, excavations at the Glastonbury and Meare Lake Villages in the early–mid 20th century recovered abundant evidence, with ‘many litres’ of charred beans recovered (Site 57: Helbaek 1953; Reid 1917). Later excavations at Meare Lake Village also produced samples rich in Celtic bean (Site 58: Caseldine 1987; Housley 1987). Large quantities of Celtic bean have also been recovered at Green Island, Dorset (Site 64: Wessex Archaeology 2003) and Le C��tel de Rozel, Jersey (Site 60: Campbell 1992b). At both these sites, and at Meare, evidence for insect infestation has been identified.

Evidence for weed seeds associated with concentrations of Celtic bean was recorded at Meare Village East (Site 58: Caseldine 1987), Le C��tel de Rozel (Site 60; Campbell 1992b) and Green Island (Site 64; Wessex Archaeology 2003). In all three sites, weed seeds were extremely sparse and the quantities too small to permit any meaningful interpretation.

Comparative analysis of dimensions

The dimensions of Celtic bean have been recorded from nine sites dating between the Middle Bronze

Age to Late Iron Age (Table 3). Small variation is evident in bean dimensions between sites, particularly in length, with the largest beans present in the Middle Bronze Age at Le Pinacle, Jersey (Site 7: Carruthers 2001) and Bestwall Quarry, Dorset (Site 11; Carruthers 2009). In comparison, Celtic bean from the Late Bronze Age site at Frog Hall Farm, Essex (Site 34; Murphy 2001) and the Middle–Late Iron Age sites at Le C��tel de Rozel, Jersey (Site 60; Campbell 1992b) and Meare and Glastonbury, Somerset (Sites 57 and 58; Helbaek 1953) appear to be slightly smaller. However, it should be noted that there is significant overlap in the dimensions of beans between all the sites and only a small number of beans have been measured from some sites.

Discussion

Research question 1: what is the nature of the evidence for Celtic bean in British prehistory?

In comparison to the abundant evidence for cereals in prehistoric Britain, evidence for Celtic bean is relatively sparse and the crop is often represented only sporadically by small quantities of beans in archaeobotanical assemblages. However, this does not necessarily indicate that the crop was insignificant and the paucity of evidence for Celtic bean has often been attributed to a preservation bias (e.g. Allot 2010; Campbell and Straker 2003; Carruthers 1991a, 2009). A number of factors can influence the presence of charred plant remains in archaeobotanical assemblages.

Firstly, different plant species and plant components have differing probabilities of preserving when charred. Charring experiments undertaken in hearths suggest that the seeds of *V. faba* can preserve well during charring and in contrast, similar experiments suggest that cereals are more sensitive to charring and are less likely to preserve (Gustafsson 2000; Guarino and Sciarrillo 2004). From the above, it is

Table 3 Size measurements for Celtic bean (*Vicia faba* L.) from British prehistoric sites. The numbers in the parentheses represent the range of the measurements. Measurements rounded to one decimal place

Site	Length (mm)	Breadth (mm)	Height (mm)
Le Pinacle (Middle Bronze Age) <i>n</i> = 183	7.1 (5.6–8.9)	5.1 (3.6–7.1)	5.0 (3.5–7.1)
Bestwall Quarry (Middle Bronze Age) <i>n</i> = 7	7.4 (6.6–7.8)	5.1 (4.0–5.7)	4.8 (3.8–5.2)
Rowden (Middle Bronze Age) <i>n</i> = 48	6.7 (5.6–8.0)	4.7 (4.3–5.7)	4.6 (4.0–5.3)
Trethellan Farm (Middle Bronze Age) <i>n</i> = 3	6.3 (6.1–6.5)	5.2 (5.0–5.5)	5.1 (4.9–5.4)
Frog Hall Farm (Late Bronze Age) <i>n</i> = 30	6.2 (4.4–8.1)	4.2 (3.4–5.6)	4.6 (3.0–6.6)
Springfield Lyons (Late Bronze Age) <i>n</i> = 3	7.1 (6.8–7.5)	5.1 (4.5–5.8)	No data
Le C��tel de Rozel (Middle–Late Iron Age) <i>n</i> = 36	6.5 (5.1–7.8)	4.6 (3.1–5.4)	4.1 (2.6–5.8)
Meare and Glastonbury (Middle–Late Iron Age) <i>n</i> = ?	6.7 (4.8–7.9)	5.1 (3.5–6.2)	4.8 (3.5–5.7)

probable the sparse evidence for Celtic bean in comparison to cereals cannot be attributed to poor preservation during charring. However, Celtic bean chaff (pods, stems) is extremely rare and has only been recorded at two sites, Saltwood Tunnel (Site 32: Stevens 2006a) and Le C�atel de Rozel (Site 60: Campbell 1992b). Charring experiments indicate that Celtic bean chaff is quickly destroyed when charred (Treasure 2014).

Secondly, the presence of plant remains in archaeobotanical assemblages is strongly influenced by crop-processing methods and requirements (Hillman 1981b; van der Veen 1992, 81–89, 2007). Celtic bean is considered to be under-represented in archaeobotanical assemblages as it does not require contact with fire during processing, reducing the possibility of accidental charring (Carruthers 2009; Dennell 1976). Moreover, Celtic bean may have been harvested as a green summer vegetable and therefore unlikely to come into contact with fire, unless accidentally charred during crop processing or food preparation (Hubbard in Hinton 1982; Carruthers 1991a, 2009). Pulses may become accidentally charred during crop processing if they are parched, roasted or dried (using fire) prior to storage or consumption, particularly in wetter regions such as Britain where it can be difficult to dry crops naturally (Butler 1990, 463–464; Fuller and Harvey 2006). For example, drying ovens or kilns were used to dry beans in Medieval Britain (Hanawalt 1986, 42) and accidents involving the charring of crops were commonplace in these structures (e.g. Graham 1812, 117). However, parching, roasting or drying (using fire) are not necessary stages of processing and the paucity of evidence for Celtic bean in prehistoric Britain may be linked to an absence of these practices (Allot 2010; Carruthers 2001; Hinton 1982). In comparison, parching is often viewed as a pre-requisite for processing glume wheats (emmer, spelt wheat), increasing the probability of charring, though other practices such as oven drying may equally have resulted in accidental charring (Halstead 2014; Nesbitt and Samuel 1996; Pe�a-Chocarro and Zapata 2014).

Other factors could have influenced the preservation of Celtic bean in archaeobotanical assemblages. For example, ethnographic evidence and documentary records attest to the use of pulse crops, including beans, as animal fodder (Jones 2005; Moffett 2006; Palmer 1996; Rippon 2001). Crops intended for fodder require less processing and may have been stored away from settlements (Jones 1996) and are subsequently less likely to become charred (Carruthers 2009; Dennell 1976). Moreover, the quantity of plant remains recovered is influenced by the scale of sampling and flotation undertaken (van der Veen 1984). For example, extensive sampling and flotation

of thousands of litres of soil at the Iron Age site at Ham Hill, Somerset has resulted in the relatively frequent recovery of small quantities of Celtic bean (Ballantyne 2014; Stevens 2006b, 2012, 2013).

Finally, it is necessary to consider the significance of large quantities of Celtic bean which have only been rarely recovered from prehistoric sites in Britain (see Fig. 4). These large quantities typically consist of a cache of charred beans, indicating that charring took place in a single 'event'. This could be accidental (i.e. conflagration of a stored crop) or deliberate (i.e. burning of a spoilt/insect-infested crop, ritual activity). Such 'events' may be termed rare and are not expected to occur at *all* sites (van der Veen and Jones 2006; van der Veen 2007). For example, large caches of Celtic bean may never have been destroyed in large conflagrations at some sites. Large scale conflagrations are unselective and often preserve plant taxa that are unlikely to come into contact with fire (Carruthers 2009). Whilst regional variation in crop husbandry regimes probably existed, the lack of evidence for similar large caches of Celtic bean at more sites is not necessarily an indication that the crop was unimportant, but rather, it reflects a preservation bias.

Research question 2: what was the nature of crop husbandry practices and cultivation conditions?

An indication of cultivation conditions may be obtained from the analysis of Celtic bean dimensions as seed size is influenced by the health of the crop, soil nutrients and water availability (Carruthers 2009, 345; Treasure *et al.* 2015). Genetic factors will also affect both the size and shape of Celtic bean (Carruthers 2009, 345) and it has been suggested that a number of varieties of Celtic bean may have been present across prehistoric Europe (see discussion in Carruthers 1991a, 110–111 and Carruthers 2001, 47–50). At present, there is insufficient data available to analyse in detail variation in Celtic bean dimensions between different sites and across different periods. The collection of larger datasets of Celtic bean dimensions would provide useful information (Carruthers 1991a, 111; Carruthers 2009, 346). Despite these limitations, it is possible to make a small number of observations concerning the dimensions of Celtic bean from archaeological sites.

The largest beans were present at the Middle Bronze sites at Le Pinacle, Jersey (Site 7: Carruthers 2001) and Bestwall Quarry, Dorset (Site 11; Carruthers 2009) and this could indicate better growing conditions. For example, manuring is known to increase the size, particularly length, of modern Celtic Black broad bean (Treasure *et al.* 2015). Interestingly, naked barley grains at Bestwall Quarry were also larger

than those recovered from contemporary sites which could be taken to indicate better growing conditions (Carruthers 2009). However, due to the small numbers of beans measured at Bestwall Quarry ($n = 7$), this interpretation should be treated with caution. It is unclear whether the smaller sizes of the beans present at other sites is due to environmental conditions or genetic factors, or a combination of both.

Despite the small quantity of data available, the considerable overlap in bean dimensions between different sites suggests that on a purely morphological basis there is little variation between Celtic bean from the Middle Bronze Age (ca. 1500 cal BC) to the later Iron Age (ca. 400 cal BC–100 cal AD). This suggests a remarkable phenotypic stability in the bean size and shape for over 1500 years in prehistoric Britain. In comparison large-seeded *V. faba* seeds appear to have diffused throughout Europe at a later date, during the Roman or Medieval periods (Zohary *et al.* 2012, 90). Therefore, there is potential to develop a paired ancient DNA and radiocarbon analysis on Celtic beans from archaeological sites (cf. Brown *et al.* 2015), to assess the timing and nature of genetic turnover in bean populations. This could then be related to wider issues of trade and exchange of crops in prehistoric and Roman/Medieval Europe.

The analysis of weed seeds associated with samples of Celtic bean can also provide useful information on crop husbandry practices and cultivation conditions. Weed seeds associated with remains of Celtic bean potentially derive from arable weed flora associated with the beans during cultivation, although, this form of analysis can only be undertaken where weed seeds are directly associated with concentrations of Celtic bean. Evidence for weed seeds was either absent or extremely sparse in most concentrations of Celtic bean, however, at Saltwood Tunnel, Kent (Site 32: Stevens 2006a) a pit containing >6000 beans was associated with a substantial quantity of weed seeds (>200). The dominant weed seeds included fat-hen, tare/pea, henbane and cleavers, all of which would be expected to occur in arable fields (Stevens 2006a; Stace 2010). Henbane typically grows on light sandy nutrient-rich soils, such as manured environments, and particularly in proximity to the sea, whilst fat-hen often grows on disturbed nutrient-rich soils, including manured soils (Grime *et al.* 1988; Stace 2010). This suggests local cultivation in a coastal area and potentially manuring (Saltwood Tunnel is situated in proximity to the coast). Interestingly, whilst henbane and cleavers were frequent in the deposit of beans, neither of these species was common in contemporary assemblages of weed seeds associated with cereals, suggesting that Celtic bean was cultivated under different conditions.

The cultivation of beans in areas of re-claimed salt marshland appears to have been widely practiced across north-western Europe during the Medieval period due to their tolerance of brackish soils (Behre 2004; Hanawalt 1986; Rippon 2000, 2001; Rippon *et al.* 2014). It is possible that the exploitation of coastal areas for the cultivation of beans has antecedents in the Bronze Age considering the location of many sites in close proximity to the coast (e.g. Trethellan Farm (Site 9: Straker 1991), Bestwall Quarry (Site 11: Carruthers 2009) and Brean Down (Site 17: Straker 1990)). The evidence from the Later Iron Age sites at Glastonbury and Meare provides potential evidence for the cultivation of beans in re-claimed salt marshland. In both these areas, there is substantial Later Medieval documentary evidence to indicate the specialised cultivation of beans on re-claimed marshland (Rippon 2001, 2004). It is possible that weed seeds associated with beans cultivated on these soils may include salt-tolerant taxa (van Zeist 1974), although this has yet to be identified and further evidence is required to confirm this. Moreover, beans cultivated in coastal areas on brackish soils may exhibit high nitrogen isotope ($\delta^{15}\text{N}$) values (cf. Britton *et al.* 2008), although high $\delta^{15}\text{N}$ could also reflect intensive manuring (Treasure *et al.* 2015). There is considerable potential to undertake stable isotope analysis ($\delta^{15}\text{N}$; $\delta^{13}\text{C}$) on Celtic bean from archaeological sites, in conjunction with an analysis of weed ecology to investigate crop husbandry practices and cultivation conditions (e.g. Bogaard *et al.* 2016; Fraser *et al.* 2011; Treasure *et al.* 2015).

Research question 3: what is the significance of Celtic bean for agriculture in British prehistory?

Currently, the earliest reliable evidence for Celtic bean, or any pulse, in prehistoric Britain is a Middle Neolithic pottery impression from the coastal site at Ogmore, Glamorgan (Site 1: Hillman 1981a; Gibson 1998). Pulses appear to be absent in Neolithic Britain (Bogaard and Jones 2007; Fairbairn 2000; Jones and Rowley-Conwy 2007) and north-western Europe as a whole (Kirleis *et al.* 2012; McClatchie *et al.* 2014; Salavert 2011). This may, however, reflect a preservation bias, rather than their actual absence (McLaren 2000). Recent evidence for Celtic bean potentially dating to the late 4th millennium BC has been identified at Beg ar Loued, Brittany (Pailler and Stéphan 2014), although direct dating is necessary to confirm this. As further archaeobotanical studies are undertaken, greater evidence for Celtic bean in Neolithic Britain may be recovered. For example, Neolithic material from Lower Hoddern Farm, East Sussex includes a number of large-seeded pulses with morphological similarities to Celtic bean (Allot 2010). To confirm the presence of Celtic bean in

Neolithic Britain, a systematic programme of directly radiocarbon dating bean macrofossils recovered from Neolithic contexts is needed.

Evidence for Celtic bean increases in frequency across Europe throughout the Bronze Age (Stika and Heiss 2013). Recent excavations at Monkton Road, Kent, suggest that Celtic bean may have been introduced (or re-introduced) together with spelt wheat in the Early Bronze Age (Site 3: Martin *et al.* 2012). However, there is currently little evidence for Celtic bean in the Early Bronze Age and it only becomes more common from the Middle Bronze Age (1500 cal BC) onwards. Between the Neolithic and Middle Bronze Age, evidence for Celtic bean is primarily present in coastal areas and this patterning may reflect the introduction of the crop from Europe during the Neolithic/Earlier Bronze Age and its protracted diffusion across mainland Britain during the Later Bronze Age and Iron Age.

The increased frequency of archaeobotanical finds of Celtic bean from the Middle Bronze Age is coincident with wider changes in agriculture throughout the Later Bronze Age, including greater crop-diversity (Pelling and Campbell 2013) and potentially a major period of agricultural intensification (Barrett 1994, 146–153; Bradley 2007, 181–193; Stevens and Fuller 2012; Yates 2007). In particular, there is evidence for spelt wheat (Carruthers 2009; Monkton 2005; Pelling 2003; Smith 2011), flax (Carruthers 2006; Stevens 2006a, 2014) and peas (Pelling 2011; Stevens 2014). Interestingly, substantial evidence for Celtic bean at Saltwood Tunnel (Stevens 2006a) and, to a lesser extent, at Cliffs End Farm (Stevens 2014) occurs alongside spelt wheat, peas and flax, possibly indicating the development of more intensive and developed crop husbandry practices at some sites during this period. These crops have also been recorded at the Later Iron Age site of Hengistbury Head (Nye and Jones 1987). However, at the majority of sites there is no clear relationship between evidence for Celtic bean and other crop types throughout the Later Bronze Age and Iron Age. Fig. 5 indicates the number of different crop types (pea, wheat, barley, flax) which have been recorded at sites with evidence for Celtic bean. In most instances, evidence for Celtic bean is associated with barley and wheat (predominantly emmer and spelt wheat), and to a lesser extent alongside either pea or flax (Supplementary Data 1).

Celtic bean may have been used in crop-rotation or as a mixed crop with cereals to improve soil fertility (Carruthers 1991a; Campbell and Straker 2003; Jones 2009). Possible evidence for crop-rotation has been identified in the Late Bronze Age at Black Patch, East Sussex (Hinton 1982). A 50 g sub-sample from a cereal grain rich storage pit produced a small

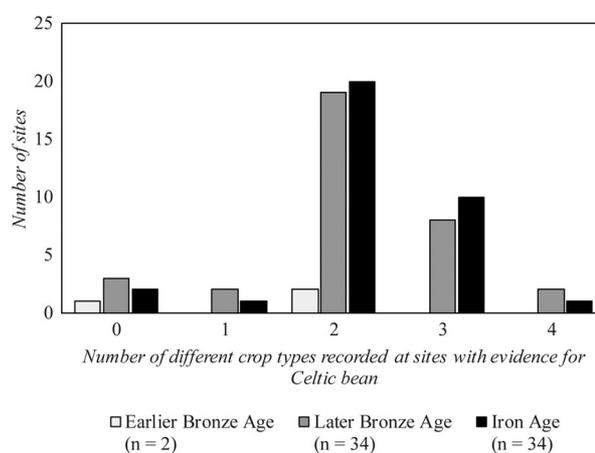


Figure 5 Number of different crop types (pea, wheat, barley and flax) recorded at sites with evidence for Celtic bean. The number of sites in each grouping is indicated in parentheses. See Supplementary Data 1 for further information.

quantity of beans and it is possible that they are the remains of a previous crop (Hinton 1982). Crop-rotation could have been a particularly important component of crop husbandry regimes in areas such as the south-west with poor, acidic soils as for example at Bestwall Quarry, Trethellan Farm, Trevilson and Rowden (Carruthers 1991a, 2009; Straker 1991; Jones 2004). It is notable that barley, which is tolerant of poor soils (Campbell and Straker 2003), was also dominant at these sites. A contrasting pattern is evident at Heathrow Terminal 5, Perryoaks and Runnymede in the Thames Valley, areas of fertile soils, with emmer and spelt wheat dominant whilst pulses are absent (Carruthers 2010a). These differences between the south-west and the Thames Valley probably reflect the development of regionality in crop husbandry regimes. However, it should be noted that Celtic bean has been recovered from sites where emmer and spelt are dominant, for example, at Foster's Field (Jones 2009, 2012) and Saltwood Tunnel (Stevens 2006a).

Evidence for Celtic bean is relatively frequent during the Iron Age, with a clustering of sites in central-southern England. There is a notable shift in the distribution of sites compared with Later Bronze Age, with a decline in the number of sites situated in the south-west and south-east, particularly around Sussex. This shift may be attributed to regional differences in crop husbandry which could in turn reflect different cultural preferences in the crops cultivated or that Celtic bean was not a necessary component of agricultural systems, for example, in terms of crop-rotation or provision of animal fodder.

Interestingly, the geographical patterning of sites across central-southern England broadly overlaps with evidence for the development of intensive cereal agriculture during the Later Iron Age (Cunliffe 2005,

410; van der Veen and Jones 2006). Evidence for peas becomes more frequent during the Later Iron Age (Campbell 2000; Campbell and Straker 2003) potentially indicating greater crop-diversity to manage risk (cf. Marston 2011) or reflecting the increasing importance of crop-rotation to facilitate intensive cultivation (see van der Veen and O'Connor 1998). The Later Iron Age sites at Meare and Glastonbury in Somerset provide strong evidence for the importance of beans in some areas at least, and possibly also at other sites where only small quantities of beans have been recovered, especially considering the preservation biases discussed earlier. The evidence from Glastonbury and Meare stands out in particular as these sites provide potential evidence for the development of highly specialised crop husbandry involving the cultivation of beans in re-claimed salt marshland (discussed above). This form of specialised cultivation may have developed during the Later Bronze Age considering the location of a number of sites in close proximity to the coast.

Conclusion

This paper has reviewed evidence for Celtic bean from 75 sites in prehistoric Britain. Neolithic and Earlier

Bronze Age evidence is rare and Celtic bean only becomes frequent from the Middle Bronze Age onwards. At the majority of sites, evidence for Celtic bean is present in very small quantities and it has only been recovered in large quantities from a few sites. The paucity of archaeobotanical evidence at many sites does not necessarily indicate that Celtic bean was an unimportant crop, but rather is likely to reflect a preservation bias. From the Middle Bronze Age to the Late Iron Age, Celtic bean appears to have been a more important crop than is currently proposed for British prehistoric agriculture.

Acknowledgements

Edward Treasure holds a Northern Bridge AHRC studentship (Grant Number: AH/L002558/1). We thank the reviewers for their constructive comments and C. Smith for help with proof-reading. E. Treasure would like to thank Richard James for providing access and permission to unpublished data for Centenary House and to Martin Jones for commenting on the evidence from Holne Moore. All other unpublished reports have been accessed online.

Appendix 1: Evidence for Celtic bean in prehistoric Britain. Plant remains were recorded numerically where possible or on a scale of abundance ('R', rare; 'P', present; 'A', abundant). The symbol '' indicates the estimated quantity of beans present. Radiocarbon dates were calibrated using IntCal13 (Reimer *et al.* 2013) and OxCal 4.2 (Bronk-Ramsey 2013). Calibrated dates are expressed at 95.4% probability.**

Site name	Period	Comments	Beans	Peas/ beans	Cereals	References
1 Ogmore	MN-LN	Pottery impression (Peterborough Ware)				Hillman (1981a)
2 Newbarn Down	EBA	Pottery impression (EBA Urn)				Scaife (1982)
3 Monkton Road	EBA		R		P	Martin <i>et al.</i> (2012)
4 Saltwood Tunnel	EBA		5		5	Stevens (2006a)
5 Hardendale Nab	EBA?	Possibly intrusive	2		0	Huntley (1988), Williams and Howard-Davis (2005)
6 Porth Killier	MBA		2		6	Ratcliffe and Straker (1996)
7 Le Pinacle	MBA	<i>V. faba</i> directly dated. 1730–1120 cal BC (3170 ± 110 bp; OxA-2519)	478*		P	Carruthers (2001)
8 Porth Cressa	MBA		1		23	Ratcliffe and Straker (1996)
9 Trethellan Farm	MBA		14		1901	Straker (1991)
10 Holne Moor	MBA?	Possibly later in date	P		P	Jones (1984), M. Jones pers comm.
11 Bestwall Quarry	MBA	<i>V. faba</i> directly dated. 1420–1130 cal BC (3045 ± 40 bp; GrA-23692) 1420–1230 cal BC (3071 ± 33 bp; OxA-12491)	P (R)		A	Carruthers (2009)
12 Scarcewater	MBA		5		48	Jones (2010)
13 Downsview	MBA		125*		78	Hinton (2002a)
14 Tremough	MBA		2		15	Jones (2015)
15 Trevilson	MBA	Abundant <i>V. faba</i> fragments.	293*		81	Jones (2004)
16 Hayne Lane	MBA		11		419	Clapham (1999a)
17 Brean Down	MBA-LBA		3		107	Straker (41990)

Continued

Continued

	Site name	Period	Comments	Beans	Peas/ beans	Cereals	References
18	Rowden	MBA-LBA		129*		15,784	Carruthers (1991a)
19	Lower Hoddern Farm	MBA-LBA	<i>V. faba</i> directly dated. 1420–1220 cal BC (3060 ± 35 bp; SUERC-30725)	A		A	Allot (2010)
20	Claypit Lane	MBA-LBA		1		1074	Hinton (2006)
21	Redwick	MBA-LBA		1		1	Caseldine <i>et al.</i> (2013)
22	Mile Oak Farm	MBA-LBA		10		990	Hinton (2002b)
23	Blackpatch	MBA-LBA		11		185	Hinton (1982)
24	Mackie Avenue	MBA-LBA	<i>V. faba</i> directly dated. 1200–970 cal BC (2890 ± 30 bp; SUERC-20209)	55	30		Smith (2010)
25	Poundbury	MBA-LBA		8	4	5749	Pelling (2011)
26	Patcham Fawcett B	MBA-LBA		1		P	Hinton (1997 cited in Tapper 2011, 199)
27	Herne Bay	LBA		2		24	Stevens <i>n.d.</i>
28	Kite's Corner	LBA		P		P	Walker <i>et al.</i> (1999 cited in Bell 2013)
29	Centenary House	LBA		1		36	Hinton (forthcoming)
30	Springfield Lyons	LBA	<i>V. faba</i> directly dated. 1010–840 cal BC; 2785 ± 29 bp; OxA-20522)	3		1487	Murphy (2013)
31	Broadley Road	LBA?		6		17	Stevens and Challinor (2009)
32	Saltwood Tunnel	LBA	<i>V. faba</i> pod fragments present. Evidence for insect infestation. <i>V. faba</i> directly dated. 1120–910 cal BC (2847 ± 35 bp; NZA-19637)	6931*		2602*	Stevens (2006a)
33	Foster's field	LBA		2238*		14,282	Jones (2009, 2012)
34	Frog Hall Farm	LBA	<i>V. faba</i> directly dated. 1120–790 cal BC (2760 ± 80 bp; HAR-2502)	500*			Murphy (2001)
35	Cobham Golf Course	LBA		1		10	Davis (2006)
36	South Hornchurch	LBA?		1		P	Scaife (2000)
37	Reading Business Park	LBA		1		14	Campbell (1992a)
38	Callestick	LBA		1		7	Gilbert and Straker (1999)
39	Lofts Farm	LBA		1		218	Murphy (1988)
40	Cliffs End Farm	LBA	<i>V. faba</i> directly dated. 980–810 cal BC (2740 ± 30 bp; SUERC-24079)	26		639	Stevens (2014)
41	Chisenbury	LBA-EIA		1?		43	Carruthers (2010b)
42	Hayne Lane	LBA-EIA		17		2099	Clapham (1999a)
43	Highdown School	LBA-EIA?		1		P	Allot (2009)
44	Slough House Farm	EIA		1		19	Murphy (1998)
45	Samson	EIA		1		330	Straker (1992)
46	Gussage All Saints	EIA		2		P	Evans and Jones (1979)
47	Wanlip	EIA-MIA			2	405	Monckton (1998)
48	Halangy Porth	MIA		3			Murphy (1983)
49	Gravelly Guy	MIA		1		3761	Moffett (2004)
50	Kingsborough	MIA		3		128	Stevens (2008)
51	Beechbrook Wood	MIA		12		19	Giorgi (2006b)
52	Stanford Wharf	MIA			1	1426	Hunter (2012)
53	The Moor	MIA-LIA		37		694	de Carle (2014)
54	Sigwells West	MIA-LIA		4		4108	de Carle (2014)
55	Winnal Down	MIA-LIA		1		P	Monk and Fasham (1980)
56	Blackhorse	MIA-LIA		1		392	Clapham (1999b)
57	Glastonbury Lake Village	MIA-LIA	'Many litres' of beans	A		A	Reid (1917), Helbaek (1953)
58	Meare Village East	MIA-LIA	Evidence for insect infestation.	666*		2684	Caseldine (1987), Helbaek (1953), Housley (1987)
59	Meare Village West	MIA-LIA		14/A		2328	G. Jones (1981, 1986), Coles <i>et al.</i> (1986)
60	Le C�atel de Rozel	MIA-LIA	<i>V. faba</i> chaff present. Evidence for insect infestation	229		81	Campbell (1992b)
61	Ham Hill	MIA-LIA		P		A	Stevens (2006b, 2012, 2013), Ballantyne (2014)
62	Maiden Castle	MIA-LIA		18		992	Palmer and Jones (1991)

Continued

Continued

Site name	Period	Comments	Beans	Peas/ beans	Cereals	References
63 West Creech	MIA-LIA		1		P	Carruthers (1991b)
64 Green Island	LIA	Evidence for insect infestation	105*		71	Wessex Archaeology (2003)
65 Springhead	LIA		1		1192	Stevens (2011)
66 Aston Clinton Bypass	LIA		1		1336	Scaife (2008)
67 Hengistbury Head	LIA		R		P	Nye and Jones (1987)
68 Ferrybridge	LIA	Possibly intrusive.	1		P	Alldritt (2005)
69 Gamston	LIA			1	425	Moffett (1991)
70 Westwood	LIA			2	151	Pelling <i>et al.</i> (2008)
71 Dragonby	LIA		1(+1?)		771	van der Veen (1996a)
72 Portland Gas Pipeline	LIA-RB	Possibly Roman.	1		P	Wessex Archaeology (2007)
73 Thanet Earth	IA		A		A	Allison <i>et al.</i> (2010)
74 Owslebury	IA		P		P	Murphy (1977 in M.K. Jones)
75 Stonea	MIA-RB	Possibly Roman	1		331	van der Veen (1996b)

References

- Alldritt, D. 2005. Carbonised plant macrofossils and charcoal, pp. 184–186 in Roberts, I. (ed.), *Ferrybridge Henge: The Ritual Landscape*. Leeds: West Yorkshire Archaeological Services.
- Allison, E., Carruthers, W. and Locker, A. 2010. Assessment of biological remains from the environmental samples, pp. 123–160 in Rady, J. (ed.), *Excavations at Thanet Earth 2007–2008*. Assessment Report Volume 1. Unpublished Report: Canterbury Archaeological Trust Report No. 2010/78.
- Allot, A. 2009. The charred plant remains, pp. 21–23 in Stevens, S. (ed.), *Archaeological Investigations at the Former Site of Highdown School, Durrington Lane, Worthing West Sussex*. Unpublished Report: Archaeology South East Report No. 2009145.
- Allot, L. 2010. Environmental remains, pp. 68–80 in Hart, D. (ed.), *A Post-Excavation Assessment and Updated Project Design for Excavations at the Brighton and Hove Wastewater Treatment Works, Lower Hoddern Farm, Peacehaven, East Sussex*. Unpublished Report: Archaeology South East Report No. 2010098.
- Ballantyne, R. 2014. Archaeobotany, pp. 148–169 in Brittain, M., Sharples, N. and Evans, C. (eds.), *Excavations at Ham Hill, Somerset (2013)*. Unpublished Report: Cambridge Archaeological Unit Report No. 1247.
- Barrett, J. 1994. *Fragments from Antiquity: An Archaeology of Social Life in Britain 2900–1200BC*. Oxford: Oxford University Press.
- Behre, K-E. 2004. Coastal development, sea-level change and settlement history during the later Holocene in the Clay district of lower Saxony (Niedersachsen), northern Germany. *Quaternary International* 112, 37–53.
- Bell, M. 2013. *The Bronze Age in the Severn Estuary and Beyond*. York: Council for British Archaeology.
- Bogaard, A. and Jones, G. 2007. Neolithic farming in Britain and central Europe: contrast or continuity? pp. 357–375 in Whittle, A. and Cummings, V. (eds.), *Going Over: The Mesolithic-Neolithic Transition in North-West Europe*. Oxford: Oxford University Press.
- Bogaard, A., Hodgson, J., Nitsch, E., Jones, G., Styring, A., Diffey, C., Pouncett, J., Herbig, C., Charles, M., Ertuğ, F., Tugay, O., Filipovic, D. and Fraser, R. 2016. Combining functional weed ecology and crop stable isotope ratios to identify cultivation intensity: a comparison of cereal production regimes in Haute Provence, France and Asturias, Spain. *Vegetation History and Archaeobotany* 25, 57–73.
- Bradley, R. 2007. *The Prehistory of Britain and Ireland*. Cambridge: Cambridge University Press.
- Britton, K., Müldner, G. and Bell, M. 2008. Stable isotope evidence for salt-marsh grazing in the Bronze age Severn estuary, UK: implications for palaeodietary analysis at coastal sites. *Journal of Archaeological Science* 35, 2111–2118.
- Bronk-Ramsey, C. 2013. *OxCal.4.2*. Oxford: Oxford University, Radiocarbon Accelerator Unit.
- Brown, T. A., Cappellini, E., Kistler, L., Lister, D. L., Oliveira, H. R., Wales, N. and Schlumbaum, A. 2015. Recent advances in ancient DNA research and their implications for archaeobotany. *Vegetation History and Archaeobotany* 24, 207–214.
- Butler, E. A. 1990. *Legumes in Antiquity: A Micromorphological Investigation of Seeds of the Viciaeae*. Unpublished PhD Dissertation, University College London.
- Campbell, G. 1992a. Bronze age plant remains, pp. 103–112 in Moore, J. and Jennings, D. (eds.), *Reading Business Park: A Bronze Age Landscape*. Oxford: Oxford University Committee for Archaeology.
- Campbell, G. 1992b. The charred plant remains, pp. 45–49 in Cunliffe, B. (ed.), *Le Câtél de Rozel, Jersey: The Excavations of 1988–1990*. *The Antiquaries Journal* 72, 18–53.
- Campbell, G. 2000. Plant utilization: The evidence from charred plant remains, pp. 45–59 in Cunliffe, B. (ed.), *The Danebury Environs Programme: The Prehistory of a Wessex Landscape Vol 1: Introduction*. London: English Heritage.
- Campbell, G. and Straker, V. 2003. Prehistoric crop husbandry in southern England: development and regionality, pp. 14–30 in Robson Brown, K.A. (ed.), *Archaeological Sciences 1999. Proceedings of the Archaeological Sciences Conference*, University of Bristol, 1999. Oxford: British Archaeological Reports, International Series 1111.
- de Carle, D. E. 2014. *Changing Plant Subsistence in Prehistoric Southwest Britain: Archaeobotanical and Anthracological Evidence from the South Cadbury Environs Project. Volumes I and II*. Unpublished PhD Dissertation, University of Sheffield.
- Carruthers, W. 1991a. The carbonised plant remains from Rowden, pp. 106–111 in Woodward, P. J. (ed.), *The South Dorset Ridgeway: Survey and Excavations 1977–1984*. Dorset: Dorset Natural History and Archaeological Society (Monograph Series No. 8).
- Carruthers, W. 1991b. Carbonised plant remains, pp. 203–209 in Allen, M. and Scaife, R. (eds.), *Redeemed from the Heath: The Archaeology of the Wytch Farm Oilfield (1987–1990)*. Dorset: Dorset Natural History and Archaeological Society (Monograph Series No. 9).
- Carruthers, W. 2001. Charred plant remains from the Bronze-Age horizon, pp. 46–50 in Patton, M. (ed.), *Le Pinnacle, Jersey: A Reassessment of the Neolithic, Chalcolithic and Bronze-Age Horizons*. *Archaeological Journal* 158, 1–61.
- Carruthers, W. 2006. Waterlogged plant remains from Perry Oaks, Appendix 9 (CD Rom), in Framework Archaeology (ed.), *Landscape Evolution in the Middle Thames Valley. Heathrow Terminal 5 Excavations, Volume 1, Perry Oaks*. Oxford and Salisbury: Framework Archaeology.
- Carruthers, W. 2009. The charred plant remains, pp. 339–348 in Ladle, L. and Woodward, A. (eds.), *Excavations at Bestwall Quarry, Wareham 1992–2005: Volume 1, the Prehistoric Landscape*. Dorchester: Dorset Natural History and Archaeological Society Monograph 19.
- Carruthers, W. 2010a. Heathrow terminal 5: Environmental overview, section 21 (CD Rom), in Framework Archaeology (ed.), *Landscape Evolution in the Middle Thames Valley. Heathrow Terminal 5 Excavations, Volume 2*. Oxford and Salisbury: Framework Archaeology.

- Carruthers, W. 2010b. The plant remains, pp. 62–64 in McOmish, D., Field, D. and Brown, G. (eds.), *The Late Bronze Age and Early Iron Age Midden site at East Chisenbury, Wiltshire*. *Wiltshire Archaeological and Natural History Magazine* **104**, 35–101.
- Caseldine, A. E. 1987. Charcoal patches from Meare Village East 1982, pp. 223–226 in Coles, J. M. (ed.), *Meare Village East: The Excavations of A. Bulleid and H. St. George Gray 1932–1956*. *Somerset Levels Papers* **13**, 6–254.
- Caseldine, A. E., Griffiths, C. and Druce, D. 2013. The botanical evidence from Redwick, pp. 95–129 in Bell, M. (ed.), *The Bronze Age in the Severn Estuary and Beyond*. York: Council for British Archaeology.
- Clapham, A. J. 1999a. Charred plant remains, pp. 112–118 in Butterworth, C. A., Hayne Lane, pp. 91–129 in Fitzpatrick, A. P., Butterworth, C. A. and Grove, J. (eds.), *Prehistoric and Roman Sites in East Devon: The A30 Honiton to Exeter Improvement*. Salisbury: Wessex Archaeology.
- Clapham, A. J. 1999b. Charred plant remains, pp. 184–188 in Butterworth, C. A., Blackhorse, pp. 160–193 in Fitzpatrick, A. P., Butterworth, C. A. and Grove, J. (eds.), *Prehistoric and Roman Sites in East Devon: The A30 Honiton to Exeter Improvement DBFO, 1996–9*. Salisbury: Wessex Archaeology.
- Coles, J. B., Rouillard, S. E. and Backway, C. 1986. The 1984 excavations at meare. *Somerset Levels Papers* **12**, 30–57.
- Cunliffe, B. 2005. *Iron Age Communities in Britain: An Account of England, Scotland and Wales from the Seventh Century BC until the Roman Conquest*. London: Routledge.
- Davis, A. 2006. *The Charred Plant Remains from Cobham Golf Course, Cobham, Kent*. Unpublished Report, CTRL Specialist Report Series. Archaeology Data Service 2006. doi:10.5284/1000230.
- Dennell, R. W. 1976. The economic importance of plant resources represented on archaeological sites. *Journal of Archaeological Science* **3**, 229–247.
- Dyer, C. 1989. *Standards of Living in the Later Middle Ages, c.1200–1520*. Cambridge: Cambridge University Press.
- Evans, A. and Jones, M. 1979. The plant remains, pp. 172–178 in Wainwright, G. J. (ed.), *Gussage All Saints: An Iron Age Settlement in Dorset*. London: English Heritage.
- Fairbairn, A. 2000. On the spread of crops across Neolithic Britain, with special reference to southern England, pp. 107–121 in Fairbairn, A. (ed.), *Plants in Neolithic Britain and Beyond*. Oxford: Oxbow Books.
- Fraser, R., Bogaard, A., Heaton, T., Charles, M., Jones, G., Christensen, B. T., Halstead, P., Merbach, I., Poulton, P. R., Sparkes, D. and Styring, A. K. 2011. Manuring and stable nitrogen isotope ratios in cereals and pulses: Towards a new archaeobotanical approach to the inference of land use and dietary practices. *Journal of Archaeological Science* **38**, 2790–2804.
- Fuller, D. Q. and Harvey, E. L. 2006. The archaeobotany of Indian pulses: identification, processing and evidence for cultivation. *Environmental Archaeology* **11**, 219–246.
- Gibson, A. 1998. Neolithic pottery from Ogmore, Glamorgan. *Archaeologia Cambrensis* **147**, 56–67.
- Gilbert, P. and Straker, V. 1999. Assessment of charred plant macrofossils, pp. 38–39 in Jones, A. M. (ed.), *The excavation of a Later Bronze Age structure at Callestick*. *Cornish Archaeology* **38**, 5–55.
- Giorgi, J. 2006a. *The Plant Remains from White Horse Stone, Aylesford, Kent*. Unpublished Report, CTRL Specialist Report Series. Archaeology Data Service 2006. doi:10.5284/1000230.
- Giorgi, J. 2006b. *The Charred Plant Remains from Beechbrook Wood, Hothfield, Kent*. Unpublished Report, CTRL Specialist Report Series. Archaeology Data Service 2006. doi:10.5284/1000230.
- Graham, P. 1812. *A General View of the Agriculture of Stirlingshire*. Edinburgh: Board of Agriculture.
- Grime, J. P., Hodgson, J. G. and Hunt, R. 1988. *Comparative Plant Ecology: A Functional Approach to Common British Species*. London: Unwin Hyman.
- Gross, A. and Butcher, A. 1995. Adaptation and investment in the age of the great storms: Agricultural policy on the manors of the principal lords of the Romney marshes and the marshland fringe, c. 1250–1320, pp. 107–117 in Eddison, J. (ed.), *Romney Marsh: The Debateable Ground*. Oxford: Oxford University Committee for Archaeology Monograph 41.
- Guarino, C. and Sciarrillo, R. 2004. Carbonized seeds in a protohistoric house: results of hearth and house experiments. *Vegetation History and Archaeobotany* **13**, 65–70.
- Gustaffson, S. 2000. Carbonized cereal grains and weed seeds in prehistoric houses – an experimental perspective. *Journal of Archaeological Science* **27**, 65–70.
- Hall, A. R. and Kenward, H. K. 2006. Development-driven archaeology: bane or boon for bioarchaeology? *Oxford Journal of Archaeology* **25**, 213–224.
- Halstead, P. 2014. *Two Oxen Ahead: Pre-Mechanized Farming in the Mediterranean*. Chichester: Wiley-Blackwell.
- Hamilton, J. and Thomas, R. 2012. Pannage, pulses and pigs: Isotopic and zooarchaeological evidence for changing pig management practices in later medieval England. *Medieval Archaeology* **56**, 234–259.
- Hanawalt, B. A. 1986. *The Ties That Bound: Peasant Families in Medieval England*. Oxford: Oxford University Press.
- Helbaek, H. 1953. Early crops in Southern England. *Proceedings of the Prehistoric Society* **18**, 194–233.
- Hillman, G. 1981a. Crop husbandry: Evidence from macroscopic remains, pp. 123–162 in Simmons, I. and Tooley, M. (eds.), *The Environment in British Prehistory*. London: Gerald Duckworth and Co. Ltd.
- Hillman, G. 1981b. Reconstructing crop husbandry practices from charred remains of crops, pp. 123–162 in Mercer, R. (ed.), *Farming Practice in British Prehistory*. Edinburgh: Edinburgh University Press.
- Hinton, P. 1982. Charred plant remains, pp. 382–390 in Drewett, P. L. (ed.), *Late Bronze Age downland economy and excavations at Black Patch, East Sussex*. *Proceedings of the Prehistoric Society* **48**, 321–400.
- Hinton, P. 2002a. Charred plant remains, pp. 197–199 in Rudling, D. (ed.), *Excavations adjacent to Coldean Lane*, pp. 141–202 in Rudling, D. (ed.), *Downland Settlement and Land-Use: The Archaeology of the Brighton Bypass*. London: English Heritage.
- Hinton, P. 2002b. Charred plant remains, pp. 68–71 in Russell, M., *Excavations at Mile Oak Farm*, pp. 5–82 in Rudling, D. (ed.), *Downland Settlement and Land-Use: The Archaeology of the Brighton Bypass*. London: English Heritage.
- Hinton, P. 2006. Charred plant remains, pp. 36–39 in Chadwick, A. M. (ed.), *Bronze Age burials and settlement and an Anglo-Saxon settlement at Claypit Lane, Westhampnett, West Sussex*. *Sussex Archaeological Collections* **144**, 7–50.
- Hinton, P. forthcoming. The charred plant remains, in James, R. (ed.), *A Late Bronze Age Settlement at Centenary House, Worthing*.
- Housley, R. A. 1987. The carbonised plant remains from Meare 1984, pp. 226–230 in Coles, J. M. (ed.), *Meare Village East: The Excavations of A. Bulleid and H. St. George Gray 1932–1956*. *Somerset Levels Papers* **13**, 6–254.
- Hunter, K. 2012. Specialist report 19: Plant macrofossils, chapter 19 (CD Rom), in Biddulph, R., Foreman, S., Stafford, E., Stansbie, D. and Nicholson, R. (eds.), *London Gateway: Iron Age and Roman Salt Making in the Thames Estuary. Excavation at Stanford Wharf Nature Reserve, Essex*. Oxford: Oxford Archaeology (Monograph No. 18).
- Huntley, J. P. 1988. *Carbonised Plant Remains from Hardendale Nab, Cumbria*. Unpublished Report, English Heritage: Ancient Monuments Laboratory Report 61/88.
- Jones, G. 1981. The carbonised plant remains, pp. 33–35 in Orme, J., Coles, J. M., Caseldine, A. E. and Bailey, G. N. (eds.), *Meare Village West 1979*. *Somerset Levels Papers* **7**, 12–69.
- Jones, G. 1986. The carbonised plant remains from Meare West 1979: 2. *Somerset Levels Papers* **12**, 57–60.
- Jones, G. 1996. Distinguishing food from fodder in the archaeobotanical record. *Environmental Archaeology* **1**, 95–98.
- Jones, G. 2005. Garden cultivation of staple crops and its implications for settlement location and continuity. *World Archaeology* **37**, 164–176.
- Jones, G. and Rowley-Conwy, P. 2007. On the importance of cereal cultivation in the British Neolithic, pp. 391–419 in Colledge, S. and Conolly, J. (eds.), *The Origins and Spread of Domestic Plants in Southwest Asia and Europe*. California: Left Coast Press.
- Jones, J. 2004. Analysis of charred plant macrofossil remains, pp. 73–80 in Jones, A. M. and Taylor, S. R. (eds.), *What Lies Beneath... St Newlyn East and Mitchell*. *Archaeological Investigations 2001*. Truro: Cornwall County Council.
- Jones, J. 2009. Plant macrofossils, in Best, J., *A Late Bronze Age Pottery Production Site and Settlement at Foster's Field, Timney's Lane, Sherborne, Dorset*. Unpublished Report. Archaeology Data Service 2009. doi:10.5284/1000076.

- Jones, J. 2010. Plant remains, pp. 142–148 in Jones, A. M. and Taylor, S. R. (eds.), *Scarcewater, Pennance, Cornwall. Archaeological Excavation of a Bronze Age and Roman Landscape*. Oxford: British Archaeological Reports, British Series 516.
- Jones, J. 2012. Plant macrofossils, pp. 239 in Best, J. and Woodward, A. (eds.), *Late Bronze Age Pottery Production: Evidence from a 12th–11th Century Cal BC Settlement at Tinney's Lane, Sherborne, Dorset. Proceedings of the Prehistoric Society* 78, 207–261.
- Jones, J. 2015. Charred plant remains, pp. 121–136 in Jones, A. M., Gossip, J. and Quinnell, H. (eds.), *Settlement and Metalworking in the Middle Bronze Age and Beyond. New Evidence from Tremough, Cornwall*. Leiden: Sidestone Press.
- Jones, M. K. 1981. The development of crop husbandry, pp. 95–127 in Jones, M. K. and Dimbleby, G. (eds.), *The Environment of Man: The Iron Age to Anglo-Saxon Period*. Oxford: British Archaeological Reports, British Series 87.
- Jones, M. K. 1984. Regional patterns in crop production, pp. 120–125 in Cunliffe, B. and Miles, D. (eds.), *Aspects of the Iron Age in Central and Southern Britain*. Oxford: Oxford University Committee for Archaeology.
- Kirleis, W., Kloß, S., Kroll, H. and Müller, J. 2012. Crop growing and gathering in the northern German Neolithic: a review supplemented by new results. *Vegetation History and Archaeobotany* 21, 221–242.
- Marston, J. M. 2011. Archaeological markers of agricultural risk management. *Journal of Anthropological Archaeology* 30, 190–205.
- Martin, J., Schuster, J. and Barclay, A. J. 2012. Evidence of an early Bronze age field system and spelt wheat growing, together with an Anglo-Saxon featured building, at Monkton Road, Minster in Thanet. *Archaeologia Cantiana* 132, 42–52.
- McClatchie, M., Bogaard, A., Colledge, S., Whitehouse, N. J., Schulting, R. J., Barratt, P. and McLaughlin, T. R. 2014. Neolithic farming in north-western Europe: archaeobotanical evidence from Ireland. *Journal of Archaeological Science* 51, 206–215.
- McLaren, S. L. 2000. Revising the wheat crops of Neolithic Britain, pp. 91–100 in Fairbairn, A. (ed.), *Plants in Neolithic Britain and Beyond*. Oxford: Oxbow Books.
- Moffett, L. 1991. *Gamston, Plant Remains from an Iron Age Site in Nottinghamshire*. Unpublished Report, English Heritage Ancient Monuments Laboratory Report No. 110/91.
- Moffett, L. 2004. The evidence from crop processing products from the Iron Age and Romano-British periods and some earlier prehistoric remains, pp. 421–455 in Lambick, G. and Allen, T. (eds.), *Gravelly Guy, Stanton Harcourt: The Development of a Prehistoric and Romano-British Community*. Oxford: Oxford University School for Archaeology.
- Moffett, L. 2006. The archaeology of medieval plant foods, pp. 41–55 in Woolgar, C., Serjeanston, D. and Waldron, T. (eds.), *Food in Medieval England: Diet and Nutrition*. Oxford: Oxford University Press.
- Monckton, A. 1998. The plant remains, pp. 75–82 in Beamish, M. (ed.), *A Middle Iron Age site at Wanlip, Leicestershire. Transactions of the Leicestershire Archaeological and Historical Society* 72, 1–91.
- Monckton, A. 2005. The charred plant remains, pp. 19–23, in Beamish, M., *A Bronze Age Settlement at Ridlington, Rutland. The Leicestershire Archaeological and Historical Society* 79, 1–26.
- Monk, M. A. and Fasham, P. J. 1980. Carbonised plant remains from two Iron Age sites in central Hampshire. *Proceedings of the Prehistoric Society* 46, 321–344.
- Murphy, P. 1977. *Early Agriculture and Environment on the Hampshire Chalklands: circa. 800 B.C. – 400 A.D.* Unpublished M.Phil Dissertation, University of Southampton.
- Murphy, P. 1983. Carbonised seeds, pp. 37–38 in Ashbee, P. (ed.), *Halangy Porth, St. Mary's, Isles of Scilly, Excavations 1975–76. Cornish Archaeology* 22, 3–46.
- Murphy, P. 1988. Plant macrofossils, pp. 281–293 in Brown, N. (ed.), *A Late Bronze Age Enclosure at Lofts Farm, Essex. Proceedings of the Prehistoric Society* 54, 249–302.
- Murphy, P. 1998. Charred plant remains, pp. 196–204 in Wallis, S. and Waughman, M. (eds.), *Archaeology and the Landscape in the Lower Blackwater Valley*. Chelmsford: Essex County Council (East Anglian Archaeology Reports No. 82).
- Murphy, P. 2001. Carbonised beans from F11, pp. 11–12 in Brooks, H., *A Bronze Age Occupation Site at Frog Hall Farm, Fingringhoe, Essex: 1975–76 Excavations*. Unpublished Report, Colchester Archaeological Trust Report No. 123.
- Murphy, P. 2013. Carbonised plant remains from Neolithic, Late Bronze Age and Roman contexts, pp. 126–140 in Brown, N. and Medlycott, M. (ed.), *The Neolithic and Bronze Age Enclosures at Springfield Lyons, Essex: Excavations 1981–1991*. Chelmsford: Essex County Council (Easton Anglian Archaeology Reports No. 149).
- Nesbitt, M. and Samuel, D. 1996. From staple crop to extinction? The archaeology and history of the hulled wheats, pp. 41–100 in Paludosi, S., Hammer, K. and Heller, J. (eds.), *Hulled Wheats. Promoting the Conservation and Use of Underutilized and Neglected Crops, Workshop on Hulled Wheats*. Rome: International Plant Genetic Resources Institute.
- Nye, S. and Jones, M. K. 1987. The carbonised plant remains, pp. 323–328 in Cunliffe, B. (ed.), *Hengistbury Head, Dorset, Volume 1*. Oxford: Oxford University Committee for Archaeology.
- Pailler, Y. and Stéphane, P. 2014. Landscape evolution and human settlement in the Iroise Sea (Brittany, France) during the Neolithic and Bronze Age. *Proceedings of the Prehistoric Society* 80, 105–139.
- Palmer, C. 1996. The role of fodder in the farming system: a case study from northern Jordan. *Environmental Archaeology* 1, 1–10.
- Palmer, C. and Jones, M. 1991. Plant resources, pp. 129–139 in Sharples, N. (ed.), *Maiden Castle: Excavation and Field Survey 1985–6*. London: English Heritage.
- Pelling, R. 2003. Charred plant remains, pp. 71–73, in P. Hutchings (ed.), *Ritual and Riverside Settlement: A Multi-Period Site at Princes Road, Dartford. Archaeologia Cantiana* 123, 41–80.
- Pelling, R. 2011. Charred plant remains, pp. 142–158 in Dinwiddy, K. E. and Bradley, P. (eds.), *Prehistoric Activity and Romano-British Settlement at Poundbury Farm, Dorchester*. Salisbury: Wessex Archaeology.
- Pelling, R. and Campbell, G. 2013. Plant resources, pp. 37–60 in Canti, M., Campbell, G. and Gearey, S. (eds.), *Stonehenge World Heritage Site Synthesis: Prehistoric Landscape, Environment and Economy*. Swindon: English Heritage Research Department Report Series 45–2013.
- Pelling, R., Campbell, G., Carruthers, W., Hunter, K. and Marshall, P. 2015. Exploring contamination (intrusion and residuality) in the archaeobotanical record: case studies from central and southern England. *Vegetation History and Archaeobotany* 24, 85–99.
- Pelling, R., Thompson, G. and Francis, R. 2008. Charred plant remains and charcoal, pp. 98–101 in Poole, K. and Webley, L. (eds.), *Prehistoric activity at Westwood, Broadstairs. Archaeologia Cantiana* 128, 75–106.
- Peña-Chocarro, L. and Zapata, L. 2014. Parching and dehulling hulled wheats, pp. 226–232 in van Gijn, A., Whittaker, J. C. and Anderson, P. C. (eds.), *Explaining and Exploring Diversity in Agricultural Technology*. Oxford: Oxbow Books.
- Pounds, N. J. G. 1994. *An Economic History of Medieval Europe* (2nd ed.). New York: Routledge.
- Ratcliffe, J. and Straker, V. 1996. *The Early Environment of Scilly: Palaeoenvironmental Assessment of Cliff-face and Intertidal Deposits 1989–1993*. Cornwall: Cornwall Archaeological Unit.
- Reid, C. 1917. Plants, wild and cultivated, pp. 625–630 in Bulleid, A. and Gray, H. S. G. (eds.), *The Glastonbury Lake Village: A Full Description of the Excavations and the Relics Discovered, 1892–1907, Vol. II*. Glastonbury: Glastonbury Antiquarian Society.
- Reimer, P. J., Bard, E., Bayliss, A., Beck, J. W., Blackwell, P. G., Bronk Ramsey, C., Buck, C. E., Cheng, H., Edwards, R. L., Freidrich, M., Grootes, P. M., Guilderson, T. P., Hafildason, H., Hajdas, I., Hatte, C., Heaton, T. J., Hoffmann, D. L., Hogg, A. G., Hughen, K. A., Kaiser, K. F., Kromer, B., Manning, S. W., Niu, M., Reimer, R. W., Richards, D. A., Scott, E. M., Southon, J. R., Staff, R. A., Turney, C. S. M., and van der Plicht, J. 2013. IntCal13 and Marine 13 radiocarbon age calibration curves 0–50 000 Years cal BP. *Radiocarbon* 55, 1869–1887.
- Renfrew, J. M. 1973. *Palaeoethnobotany: The Prehistoric Food Plants of the Near East and Europe*. London: Methuen.
- Rippon, S. 2000. The historic landscapes of the Severn estuary levels. *Archaeology in the Severn Estuary* 11, 119–135.
- Rippon, S. 2001. Adaption to a changing environment: The response of marshland communities to the late medieval 'crisis'. *Journal of Wetland Archaeology* 1, 15–39.

- Rippon, S. 2004. Making the most of a bad situation? Glastonbury Abbey, Meare, and the medieval exploitation of wetland resources in the Somerset levels. *Medieval Archaeology* **48**, 91–130.
- Rippon, S., Wainwright, A. and Smart, C. 2014. Farming regions in Medieval England: The archaeobotanical and zooarchaeological evidence. *Medieval Archaeology* **58**, 195–255.
- Roberts, B. W., Uckelmann, M. and Brandherm, D. 2013. Old father time: The chronology of the Bronze age in Western Europe, pp. 17–46 in Fokkens, H. and Harding, A. (eds.), *The Oxford Handbook of Bronze Age Europe*. Oxford: Oxford University Press.
- Salavert, A. 2011. Plant economy of the first farmers of central Belgium (Linearbandkeramik, 5200–5000 BC). *Vegetation History and Archaeobotany* **20**, 321–332.
- Scaife, R. 1982. An Early Bronze Age record of *Vicia faba* L. (*Horsebean*) from *Newbarn Down, Isle of Wight*. Unpublished Report, English Heritage: Ancient Monuments Laboratory Report No. 3051.
- Scaife, R. 2000. Charred plant remains, pp. 346–347 in Guttman, E. B. A. and Last, J. (eds.), *A Late Bronze Age Landscape at South Hornchurch, Essex*. *Proceedings of the Prehistoric Society* **66**, 319–359.
- Scaife, R. 2008. The charred plant remains, pp. 147–156 in Masefield, R. (ed.), *Prehistoric and Later Settlement and Landscape from Chiltern Scarp to Aylesbury Vale: The Archaeology of the Aston Clinton Bypass, Buckinghamshire*. Oxford: British Archaeological Reports, British Series 473.
- Smith, W. 2010. The charred plant remains, pp. 38–39 in Mullin, D., Biddulph, E. and Brown, R. (eds.), *A Bronze Age Settlement, Roman Structures and a Field System at Hassocks, West Sussex*. *Sussex Archaeological Collections* **148**, 17–46.
- Smith, W. 2011. Charred plant remains, pp. 155–169 in Simmonds, A., Wenban-Smith, F., Bates, M., Powell, K., Skyes, D., Devaney, R., Stansbie, D. and Score, D. (eds.), *Excavations in North-West Kent 2005–2007: One Hundred Thousand Years of Human Activity in and Around the Darent Valley*. Oxford: Oxford Archaeology (Monograph No. 11).
- Stace, C. 2010. *New Flora of the British Isles*. Cambridge: Cambridge University Press.
- Stevens, C. 2006a. *The Charred Plant Remains from Saltwood Tunnel, Kent*. Unpublished Report, CTRL Specialist Report Series. Archaeology Data Service 2006. [doi:10.5284/1000230](https://doi.org/10.5284/1000230).
- Stevens, C. 2006b. Charred plant remains, pp. 55–58 in Leivers, M., Chisham, C., Knight, S. and Stevens, C. (eds.), *Excavations at Ham Hill Quarry, Hamdon Hill, Montacute, 2002*. *Somerset Archaeology and Natural History* **150**, 39–62.
- Stevens, C. 2008. Cereal agriculture and cremation activities, pp. 296–299 in Allen, M.J., Leivers, M. and Ellis, C. (eds.), *Neolithic causewayed enclosures and later prehistoric farming: Duality, imposition and the role of predecessors at Kingsborough, Isle of Sheppey, Kent, UK*. *Proceedings of the Prehistoric Society* **74**, 235–322.
- Stevens, C. 2011. Charred plant remains from Springhead, pp. 95–105 in Barnett, C., McKinley, J. I., Stafford, E., Grimm, J. M. and Stevens, C. (eds.), *Settling the Ebbsfleet Valley: High Speed 1 Excavations at Springhead and Northfleet, Kent. The Late Iron Age, Roman, Saxon, and Medieval Landscape. Volume 3: Late Iron Age to Roman Human Remains and Environmental Reports*. Salisbury: Oxford-Wessex Archaeology.
- Stevens, C. 2012. Archaeobotany, pp. 74–86 in Slater, A. and Brittain, M. (eds.), *Excavations at Ham Hill, Somerset (2011)*. Unpublished Report, Cambridge Archaeological Unit Report No. 1101.
- Stevens, C. 2013. Archaeobotany, pp. 92–104 in Brittain, M. (ed.), *Excavations at Ham Hill, Somerset (2012)*. Unpublished Report, Cambridge Archaeological Unit Report No. 1159.
- Stevens, C. 2014. Environmental evidence charred and mineralised plant remains, pp. 193–199 in McKinley, J. I., Leivers, M., Schuster, J., Marshall, P., Barclay, A. J. and Stoodley, N. (eds.), *Cliffs End Farm, Isle of Thanet, Kent: A Mortuary and Ritual Site of the Bronze Age, Iron Age and Anglo-Saxon Period with Evidence for Long-distance Maritime Mobility*. Salisbury: Wessex Archaeology.
- Stevens, C. n.d. Charred plant remains, pp. 19–22 in Leivers, M. and Dinwiddy, K. E. (eds.), *Excavation of a Multi-Period Site at Herne Bay, Kent*. Unpublished Report, Wessex Archaeology. Kent Archaeological Society eArchaeological Reports. <http://www.kentarchaeology.org.uk/10/034.pdf>
- Stevens, C. and Challinor, D. 2009. Environmental evidence, pp. 91–92, in Dinwiddy, K. and Schuster, J., Thanet's Longest Excavation: archaeological investigations along the route of the Weatherlees-Margate-Broadstairs wastewater pipeline, pp. 57–174 in Andrews, P., Dinwiddy, K. E., Ellis, C., Hutcheson, A., Philpotts, C., Powell, A. B. and Schuster, J. (eds.), *Kentish Sites and Sites of Kent: A Miscellany of Four Archaeological Excavations*. Salisbury: Wessex Archaeology.
- Stevens, C. and Fuller, D. Q. 2012. Did neolithic farming fail? The case of a Bronze age agricultural revolution in the British Isles. *Antiquity* **86**, 707–722.
- Stika, H.-P. and Heiss, A. G. 2013. Plant cultivation in the Bronze age, pp. 348–369 in Fokkens, H. and Harding, A. (eds.), *The Oxford Handbook of European Bronze Age*. Oxford: Oxford University Press.
- Straker, V. 1990. Charred plant macrofossils, pp. 211–219 in Bell, M. (ed.), *Brean Down Excavations 1983–1987*. London: English Heritage.
- Straker, V. 1991. Charred plant macrofossils, pp. 161–179 in Nowakowski, J. A. (ed.), *Trethellan Farm, Newquay: Excavation of a Lowland Bronze Age Settlement and Iron Age Cemetery*. *Cornish Archaeology* **30**, 5–242.
- Straker, V. 1992. Isles of Scilly: Assessment of Environmental Potential of Sites at Porth Killier, St. Agnes, Samson, Tean and St. Mary's. Unpublished Report, English Heritage Ancient Monuments Laboratory Report No. 22/92.
- Tapper, R. Q. 2011. *Middle and Late Bronze Age Settlement on the South Downs: The Case Study of Black Patch*. Unpublished PhD Dissertation, University of Sussex.
- Treasure E. R. 2014. 'Evidently Carbonised by Fire Action': An Archaeobotanical and Experimental Study of *Vicia faba* L. (*Broad bean, Horsebean*) in *Prehistoric Britain*. Unpublished Undergraduate Dissertation, Durham University.
- Treasure, E. R., Church, M. J. and Gröcke, D. R. 2015. The influence of manuring on stable isotopes ($\delta^{13}C$ and $\delta^{15}N$) in Celtic bean (*Vicia faba* L.): archaeobotanical and palaeodietary implications. *Archaeological and Anthropological Sciences*. [doi:10.1007/s12520-015-0243-6](https://doi.org/10.1007/s12520-015-0243-6).
- Tusser, T. 1580. *Five Hundred Pointes of Good Husbandrie*. 1878 edition. London: English Dialect Society.
- van der Veen, M. 1984. Sampling for seeds, pp. 193–199 in van Zeist, W. and Casparie, W.A. (eds.), *Plants and Ancient Man: Studies in Palaeoethnobotany*. Rotterdam: A.A. Balkema.
- van der Veen, M. 1992. *Crop Husbandry Regimes. An Archaeobotanical Study of Farming in Northern England: 1000 BC–AD 500*. Sheffield: JR Collis Publications.
- van der Veen, M. 1996a. The plant macrofossils from Dragonby, pp. 197–213 in May, J. (ed.), *Dragonby: Report on Excavations at an Iron Age and Romano-British Settlement in North Lincolnshire*. Oxford: Oxbow Books.
- van der Veen, M. 1996b. Plant remains, pp. 613–639 in Jackson, R. P. J. and Pottery, T. W. (eds.), *Excavations at Stonea, Cambridgeshire 1980–1985*. London: British Museum Press.
- van der Veen, M. 2007. Formation processes of desiccated and carbonized plant remain: The identification of routine practice. *Journal of Archaeological Science* **34**, 968–990.
- van der Veen, M. and Jones, G. 2006. A re-analysis of agricultural production and consumption: implications for understanding the British Iron age. *Vegetation History and Archaeobotany* **15**, 217–228.
- van der Veen, M. and O'Connor, T. 1998. The expansion of agricultural production in the late Iron Age and Roman Britain, pp. 127–143 in Bayley, J. (ed.), *Science in Archaeology: An Agenda for the Future*. London: English Heritage.
- Walker, M.J.C., Caseldine, A.E., Crowther, J., Johnson, S., James, J.H. and Macphail, R. 1999. *Palaeoenvironmental Assessment of Kite's Corner Late Bronze Age Site, Near Bristol*. Unpublished Report prepared for Glamorgan-Gwent Archaeological Trust.
- Wessex Archaeology. 2003. Green Island, Poole Harbour, Dorset. *An Archaeological Evaluation and an Assessment of the Results*. Unpublished Report, Wessex Archaeology Report No. 52568.07.
- Wessex Archaeology. 2007. Portland Gas Pipeline, Dorset. *Archaeological Evaluation*. Unpublished Report, Wessex Archaeology Report No. 60715.03.
- Williams, D. 1999. Plant macrofossils, pp. 109–112 in White, S.I. and Smith, G. (eds.), *A Funerary and Ceremonial Centre at Capel Eithin, Gaerwen, Anglesey: Excavations of Neolithic, Bronze Age, Roman and Early Medieval features in 1980 and*

1981. Transactions of the Anglesey Antiquarian Society 1999, 9–166.
- Williams, J. H. and Howard-Davis, C. 2005. Excavations on a Bronze age cairn at Hardendale Nab, Shap, Cumbria. *Archaeological Journal* **161**, 11–53.
- Yates, D. T. 2007. *Land, Power and Prestige: Bronze Age Field Systems in Southern England*. Oxford: Oxbow Books.
- van Zeist, W. 1974. Palaeobotanical studies of settlement sites in the coastal area of the Netherlands. *Palaeohistoria* **XVI**, 223–371.
- Zohary, D., Hopf, M. and Weiss, E. 2012. *Domestication of Plants in the Old World: The Origin and Spread of Domesticated Plants in Southwest Asia, Europe, and the Mediterranean Basin*. Oxford: Oxford University Press.